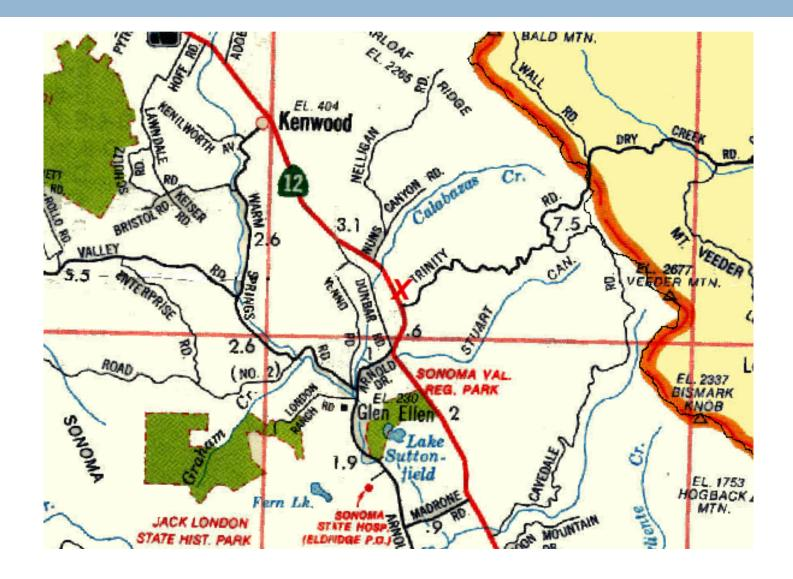
Board of Supervisors January 26, 2021

Turkey Farm Cannabis Cultivation & Centralized Processing Operation

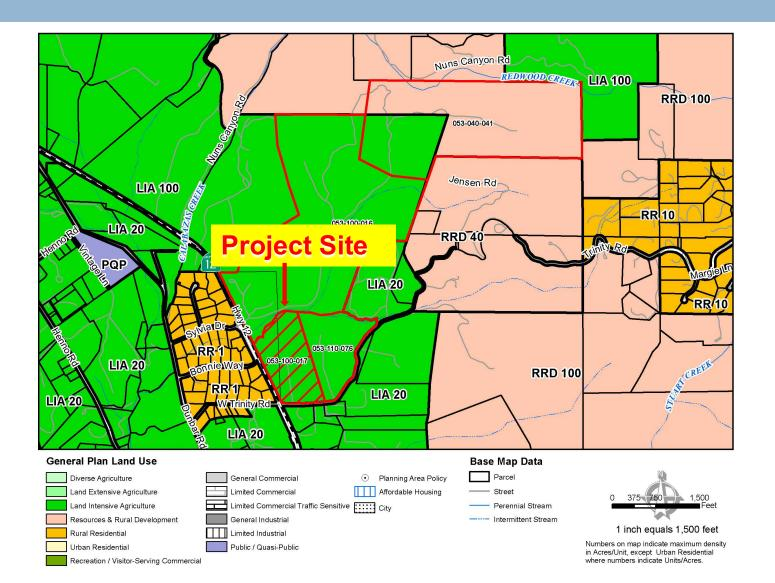
101 Trinity Road, Glen Ellen UPC19-0002, Use Permit Sou S. Garner - MIG



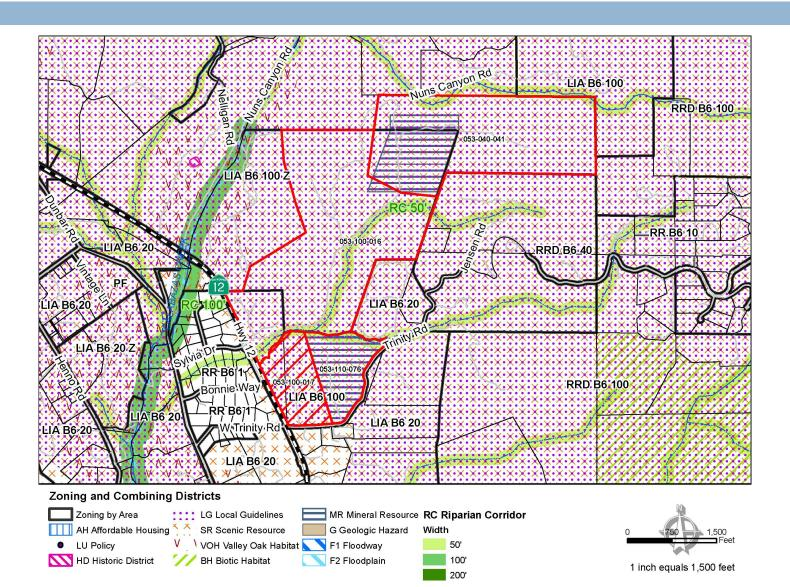
Vicinity Map



Land Use Map



Zoning Map



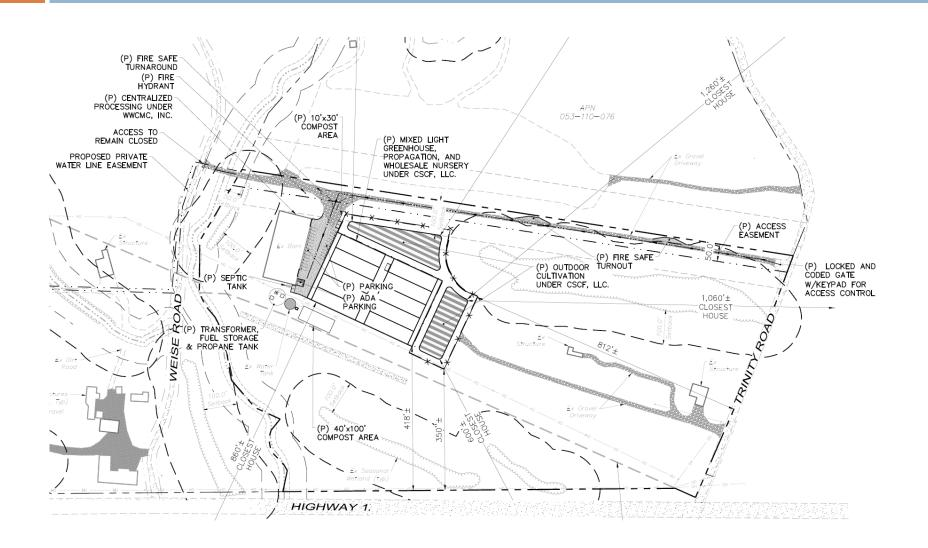
Aerial & Surrounding Uses



Project Proposal

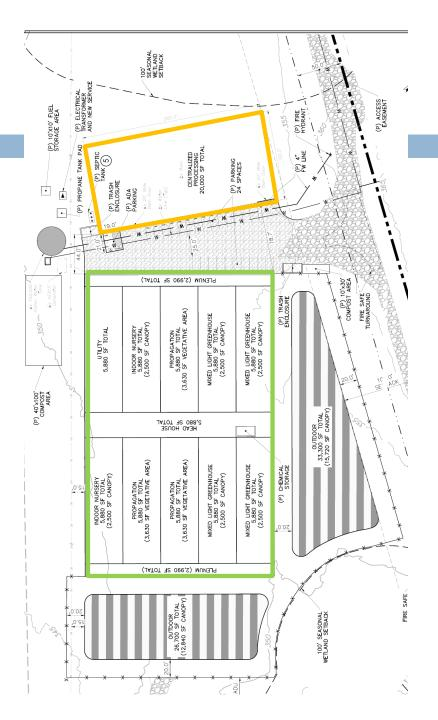
- Cultivation Total: 43,560 Sq. Ft. operated by CSCF, LLC;
 - Cannabis Cultivation
 - Specialty Indoor Wholesale Nursery: 5,000 SF
 - Small Mixed Light Cultivation: 10,000 sq.ft.;
 - Medium Outdoor: 28,560 sq. ft.; and
 - Propagation: 10,890 sq. ft. of non-flowering propagation (25% of total cultivation).
- Centralized Cannabis Processing: 20,000 Sq. Ft. operated by WWCMC, Inc.
 - Distributor-Transport-Only Permit

Site Plan



Operations

- □ 17 fulltime employees
- Hours of operation 24-hours, 7 days a week
 - Deliveries and shipping limited to 6am-5pm Monday – Friday
- Closed to the public
- Security features includes:
 - Centrally monitored burglar alarm system
 - Lasers
 - motion sensors
 - video surveillance and recording
 - Secure gate at entrance



Sonoma County Policies and Standards Consistency

General Plan Consistency

General Plan Land Use – Land Intensive Agriculture	Project Compliance
1) Protect the full range of agricultural uses for the long term	\checkmark
2) Prioritize water conservation/management in projects	\checkmark
3) Discourage high-intensity development	\checkmark
4) Avoid night sky pollution	\checkmark
5) Preserve the natural, visual and scenic resources of the site	\checkmark

Zoning Consistency

Land Intensive Agriculture Base Zone LG/MTN / RC/ SR Combining Zones	Pı	roject Compliance
1) Commercial cannabis operations allowed by Use Permit	✓	Ordinance. 6245 Table 1A
2) Setbacks, Building Height, Square footage limitations	\checkmark	Complies
3) Maximum Lot Coverage; 85,000 sq. ft or 5%	\checkmark	<85,000 SF
4) Taylor/Sonoma/Mayacamas Mountains Local Guidelines Combining District	✓	Not Applicable
5) Riparian Corridor Combining Zone Designation	\checkmark	Complies
6) Scenic Resources Combining Zone Designation	\checkmark	Complies

Cannabis Ordinance Consistency

Development Criteria for LIA per Cannabis Ordinance (Sec. 26-88-254(f))	Project Compliance	
1) Centralized processing operation / Distributor-Transport Only Allowed Use Permit	√	Complies
2) Minimum lot size 10 acres	\checkmark	Complies
3) No more than 9 centralized processing facilities in Ag Zones	\checkmark	None approved
4) Minimum mixed-use/outdoor property line setback 100 ft	\checkmark	Complies
6) Minimum mixed-use / outdoor school/park setback 1000 ft	\checkmark	Complies
7) Biotic Resources	\checkmark	None
8) Riparian Corridor Stream Conservation Area	\checkmark	Complies

Cannabis Ordinance Consistency

Development Criteria for LIA per Cannabis Ordinance (Sec. 26-88-254(f)) – Development Criteria	F	Project Compliance
9) No loss of significant farmland	\checkmark	None
8) Compliance with Williamson Act	\checkmark	None
10) No Historic District; No impacts on cultural resources	\checkmark	None
12) Site Security Plan	\checkmark	Complies
13) Energy 100%	\checkmark	Complies
14) Lighting fully shielded and fully contained	\checkmark	Complies

Cannabis Ordinance Consistency

Development Criteria for LIA per Cannabis Ordinance (Sec. 26-88-254(f)) – Development Criteria	F	Project Compliance
15) Odor	\checkmark	Complies
16) Hours – $24/7$; deliveries and shipping 8-5pm unless a permit is obtained	\checkmark	Complies
17) Noise Guidelines	\checkmark	Complies
18) Groundwater use	\checkmark	Zone 3
19) Waste Management Plan	\checkmark	Complies
20) Waste-Water Discharge	\checkmark	Complies

Project Analysis

Fire

- Moderate Fire Hazard Severity Zone
- County Fire Prevention Division requires a secondary emergency vehicle access road, turnouts, and turnarounds

Water Usage

 Estimated water demand would not exceed the rate of groundwater recharge and storage

Odor

- Odor from existing uses have not resulted in odor complaints
- Activated carbon filters and an odor neutralizing agent in the greenhouse and processing building interiors or exhaust systems
- Security
 - Plan meets ordinance requirements for security fencing, cameras, lighting and alarms

Environmental Determination

- CEQA environmental review determined all potential impacts can be mitigated to a Less Than Significant level
 - Air Quality
 - Biological Resources
 - Noise
- Agency comments responded to and addressed
 - CDFW Response and Errata included in Attachment 11
 - NOAA National Marine Fisheries Service Response included in Attachment 12

Public Notification

- MND Notice of Intent:
 December 11, 2020
 - Mailed
 - Posted on-site

- CDFW and NOAA National Marine
 Fisheries Service responded to the IS/MND
- One Public Comment

- BOS Hearing Notice: January 14, 2021
 - Mailed
 - Posted on-site

 One Public Comment received as of January 20, 2021

Staff Recommendation

- A. Exercise original jurisdiction over application.
- B. Adopt a Resolution approving a commercial cannabis operation and adopt the ISMND with Mitigation Measures



