Smith Road Vacation

Board of Supervisors

October 6, 2020 File ID: RWV20-0001

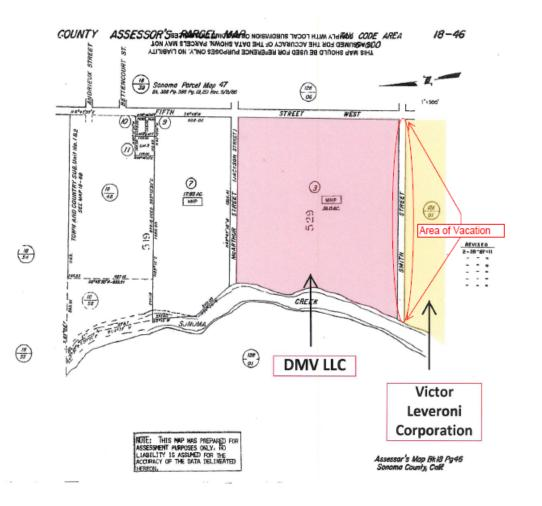




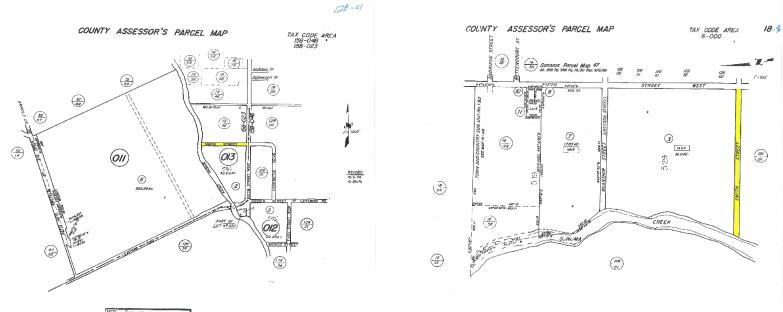
RIGHT-OF-WAY VACATION

Consider the petition to vacate the PUBLIC'S **INTEREST** in a portion of County Right Of Way known as Smith Street running from Sonoma Creek to Fifth Street West, Between Assessor Parcel Numbers 018-460-003 & 128-011-013

(First District)



ASSESSOR PARCEL MAPS (BOOK 18-46 & 128-01

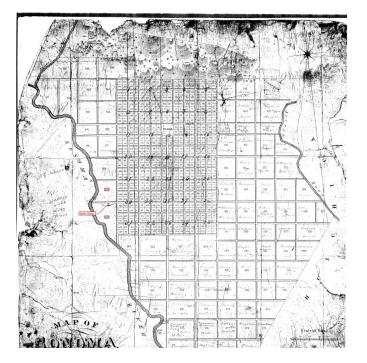


NTTE: THIS MAP WAS PREPARED FOR

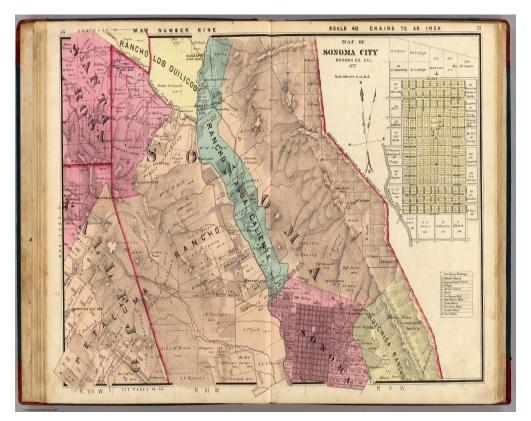
NOTE: THIS MAP WAS PREPARED FOR ASSESSMENT PURPOSES ONLY. NO

HISTORY

Map of the Pueblo Of Sonoma (1850)



1877 County Atlas (Jasper O'Farrell Map)



RECOMMENDATION

PRMD staff recommends adoption of the resolution to vacate the PUBLIC'S INTEREST of a portion of County Right Of Way between Sonoma Creek and Fifth Street West, and between Assessor Parcel Numbers 018-460-003 & 128-011-013

