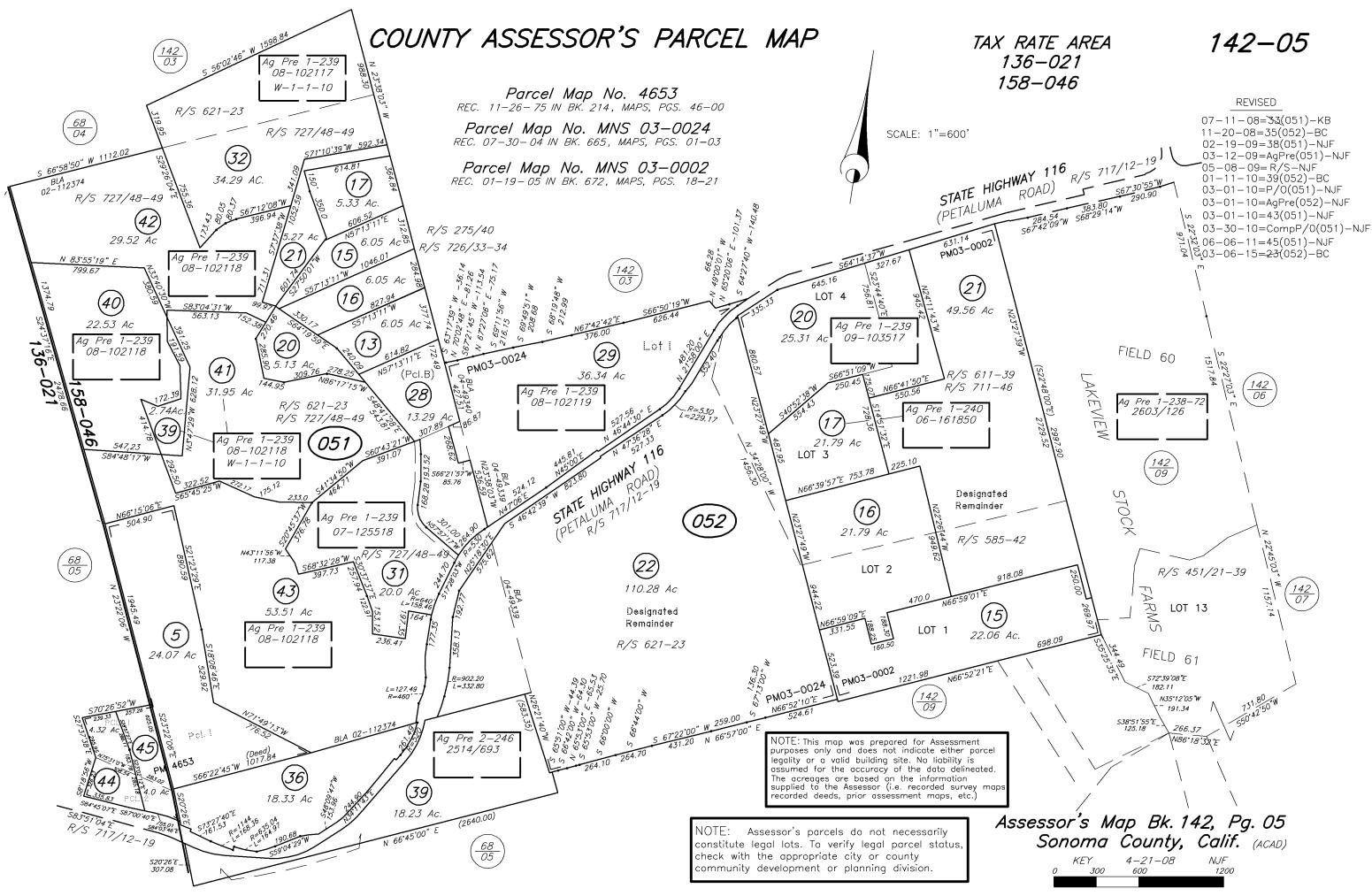

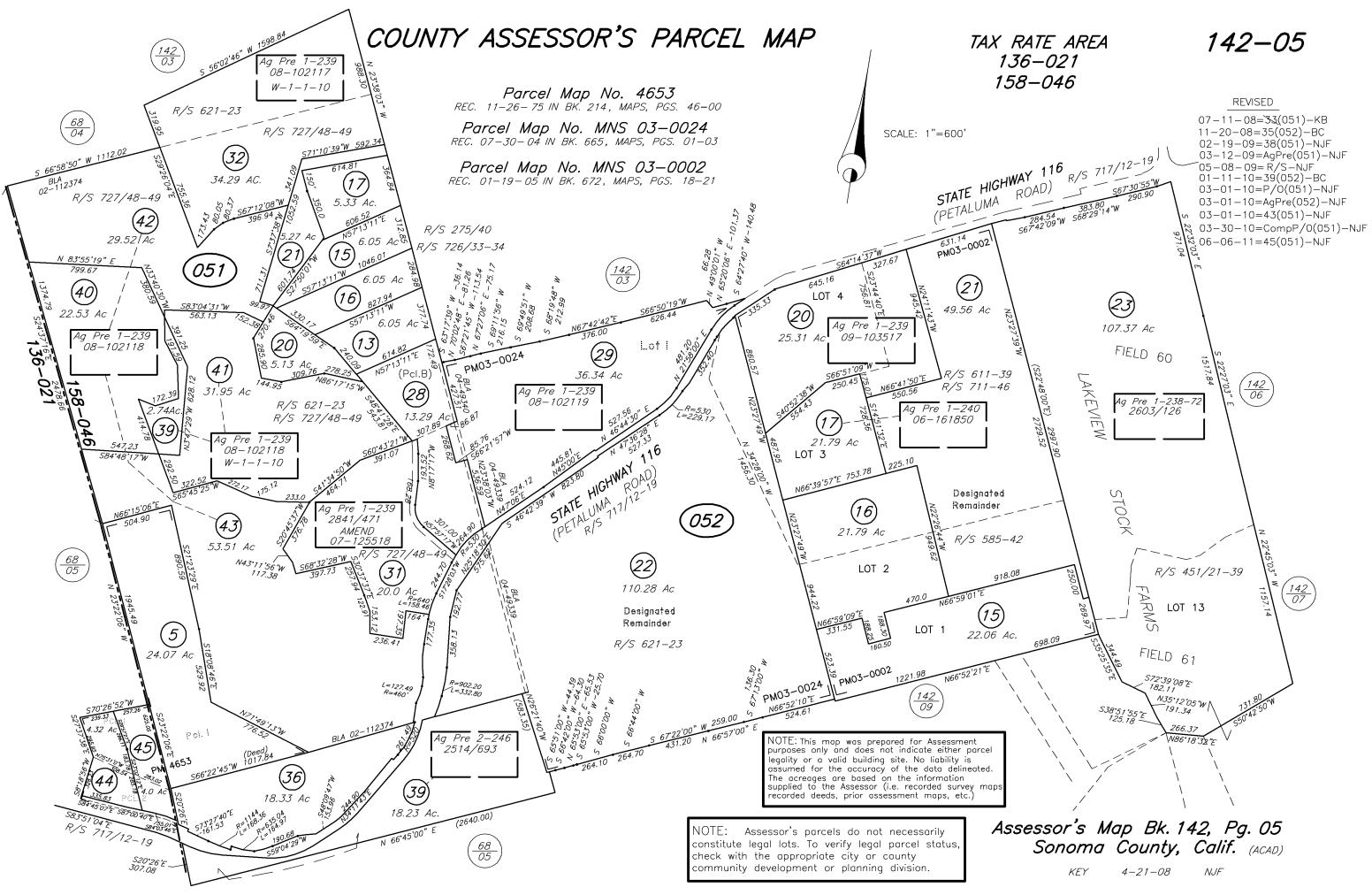


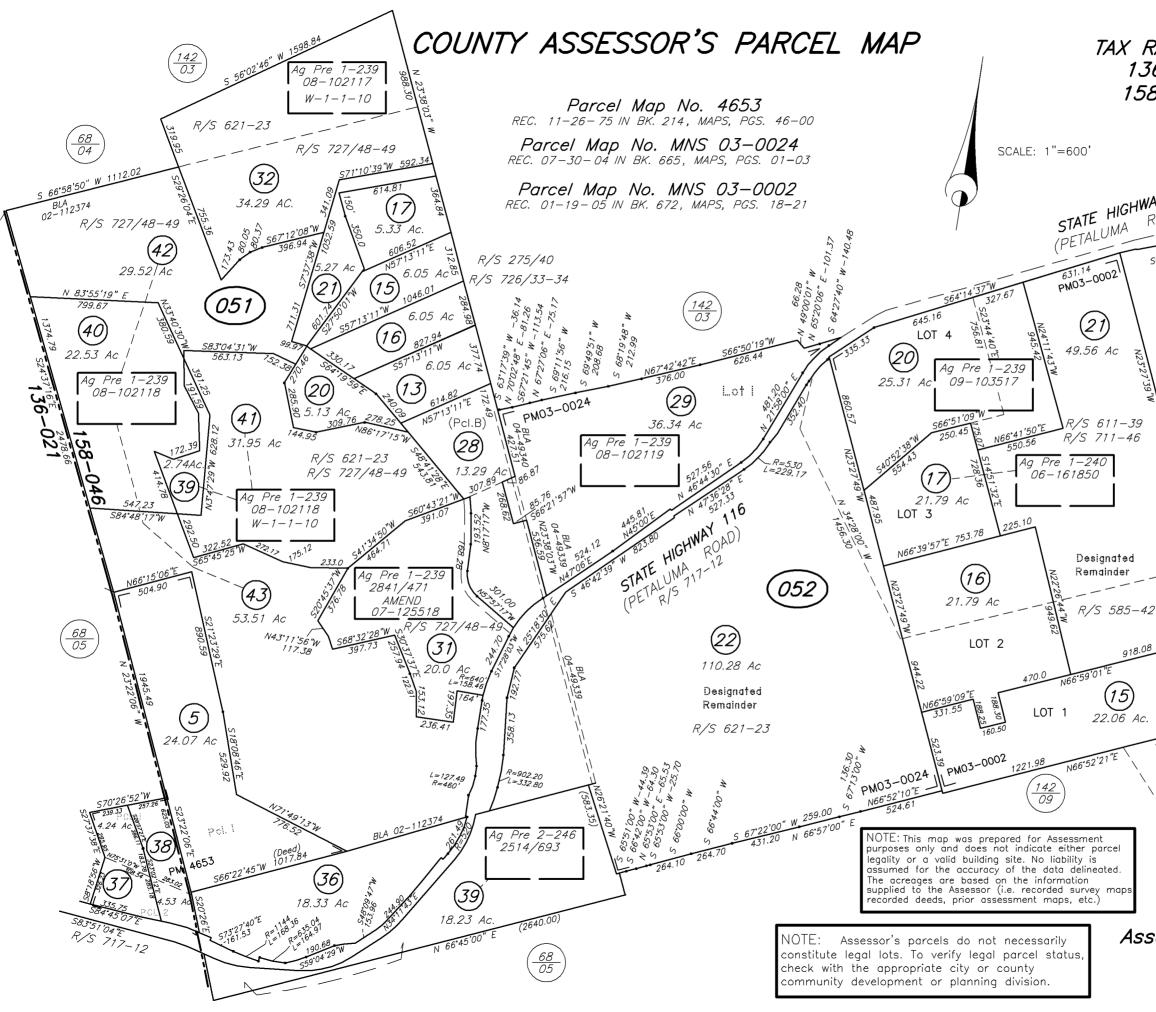
142-05 TAX RATE AREA 136-021 158-046 REVISED 07-11-08=33(051)-KB 11-20-08=35(052)-BC STATE HIGHWAY 116 R/S 717-12) 02-19-09=38(051)-NJF 03-12-09=AgPre(051)-NJF 05-08-09=R/S-NJF 01-11-10=39(052)-BC 03-01-10=P/O(051)-NJF 383.80 284.54 S67'42'09'W S68'29'14'W 03-01-10=AqPre(052)-NJF 03-01-10=43(051)-NJF 03-30-10=CompP/0(051)-NJF (23) 107.37 Ac FIELD 60 LAKEVIEW (<u>142</u> 06 Ag Pre 1-238-72 2603/126 STOCK R/S 451/21-39 <u>142</u> 07 FARMS LOT 13 FIELD 61 S72•39'08"E 182.11 N35'12'05"W S38\*51\*55"E 125.18 -191.34 266.37 N86'18'32"E

> Assessor's Map Bk. 142, Pg. 05 Sonoma County, Calif. (ACAD) KEY 4-21-08 NJF









142-05 TAX RATE AREA 136-021 158-046 REVISED 07-11-08=33(051)-KB 11-20-08=35(052)-BC STATE HIGHWAY 116 R/S 717-12) 02-19-09=38(051)-NJF 03-12-09=AgPre(051)-NJF 05-08-09=R/S-NJF 01-11-10=39(052)-BC 03-01-10=P/O(051)-NJF 383.80 284.54 S67'42'09'W S68'29'14'W 03-01-10=AqPre(052)-NJF 03-01-10=43(051)-NJF 03-30-10=CompP/0(051)-NJF (23) 107.37 Ac FIELD 60 LAKEVIEW (<u>142</u> 06 Ag Pre 1-238-72 2603/126 STOCK R/S 451/21-39 <u>142</u> 07 FARMS LOT 13 FIELD 61 S72•39'08"E 182.11 N35'12'05"W S38\*51\*55"E 125.18 -191.34 266.37 N86'18'32"E

> Assessor's Map Bk. 142, Pg. 05 Sonoma County, Calif. (ACAD) KEY 4-21-08 NJF